## National Census 2021 Dashboard for the Parish of Blackburn: St Stephen in the deanery of BLACKBURN WITH DARWEN

90%

80%

70%

30%

20%

10%

0%

0%

Owned outright

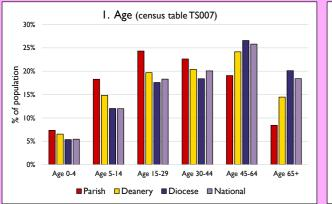
Mortgage

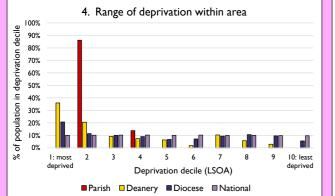
5 60%

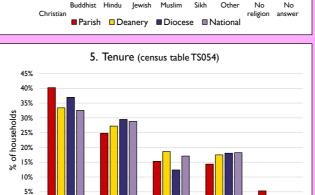
igindod 40%

ę

~



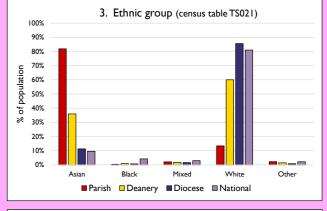


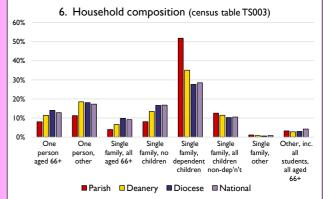


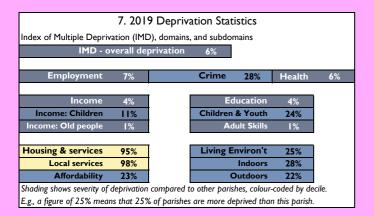
Social Rented

■ Parish □ Deanery ■ Diocese □ National

2. Religion (census table TS030)







	Parish	Deanery	Diocese	National
Population	5,963	153,239	1,384,414	56,506,784
Occupied households	1,607	58,076	587,35 I	23,444,438
Living in households	5,836	151,858	1,355,800	55,542,946
Average household size	3.63	2.61	2.31	2.37
Living in communal estab'ts	127	1,381	28,614	963,838

Private Rented

## Parish, Deanery and Diocese codes

Parish	530043 St. Stephen Blackburn
Deanery	53102 BLACKBURN WITH DARWEN
Diocese	3 Blackburn

## Notes & definitions

Census and deprivation statistics have been mapped onto parish boundaries, and are therefore approximations.

Other

Census data as shown in figures 1-3,5, & 6 are derived from the National Census 2021 produced by the Office of National Statistics (ONS). For details from ONS see: https://www.nomisweb.co.uk/sources/census\_2021.

Deprivation statistics are derived from the English Indices of Deprivation 2019, produced by the Ministry of Housing, Communities & Local Government. More details can be found at: https://www.gov.uk/government/statistics/english-indices-of-deprivation-2019.

Deprivation statistics are published at LSOA level. Figure 4 shows how the population of each area is split across LSOAs, categorised by LSOA deprivation decile. For more detailed parish census and deprivation information, see: https://www.churchofengland.org/about/data-services/resources-publications-and-data#na . For an interactive map showing parish deprivation and census statistics, see: http://arcg.is/1RaS4CS .

Parish deprivation statistics in figure 7 are colour-coded by parish deprivation decile:

	<most deprived<="" th=""><th colspan="4"> Medium</th><th colspan="3"> Least deprived&gt;</th></most>				Medium				Least deprived>		
Coding	5%	15%	25%	35%	45%	55%	65%	75%	85%	95%	

Produced by the Data Services Team, Church House, Great Smith Street, London SWIP 3AZ. Date of production: 27/2/2024. Version 32; index: 10698

Every effort has been made to ensure that data are reliable. We would be grateful to be notified of errors and to receive comments/suggestions: please email statistics.unit@churchofengland.org

